

### 2012 CITY PLANNING COMMISSIONERS

David Motzenbecker - PresidentMayor's RepresentativeTheodore Tucker - Vice PresidentMayoral AppointeeLauren Huynh - SecretaryMayoral AppointeeCouncil Member Gary SchiffCity Council AppointeeRyan KronzerCity Council AppointeeDan CohenHennepin County Representative

Richard Mammen School Board Member
Liz Wielinski Park Board Member
Alissa Luepke-Pier Mayoral Appointee
Vacant Mayoral Appointee

#### **CITY PLANNING COMMISSION**

The Minneapolis City Planning Commission is staffed by the Planning Division of the Community Planning and Economic Development Department. The Interim Planning Director is Jason Wittenberg.

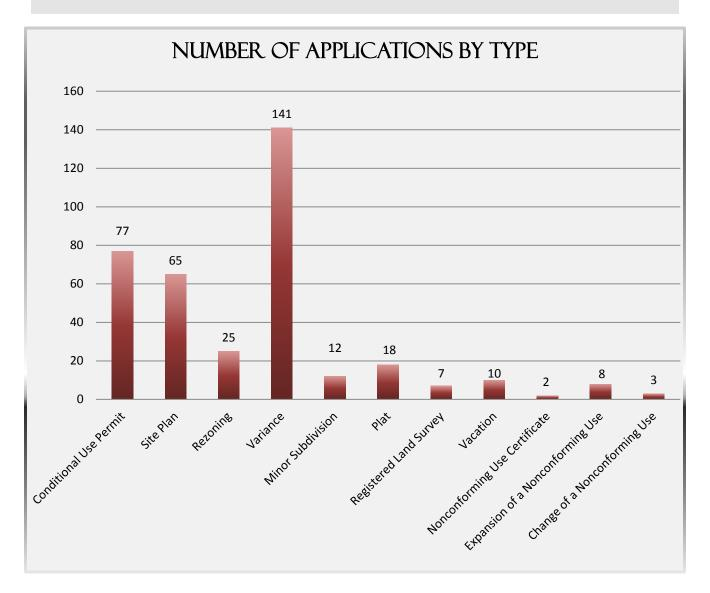
The Department of Community Planning and Economic Development works to grow a sustainable city. As we conduct our work, we strive to be:

- Effective public servants;
- Proactive, creative problem solvers;
- Responsible stewards of public resources;
- Strategic partners with enterprise, public and private entities; and
- Respectful public administrators who are responsive to the diverse cultures and changing needs of our community.

The City Planning Commission is charged with long-range planning for the City and is responsible for advising the City Council on matters of development, zoning, and capital improvements. It is a citizens' committee that works with the staff of the CPED-Planning Division on the development of plans and the review of development applications. The Planning Commission consists of City Council and mayoral appointments and representatives from the School Board, Park Board, Hennepin County, and the City Council. Specific responsibilities include:

Preparation of the City's comprehensive plan
Review and recommendation on area or issue-specific plans consistent with the comprehensive plan
Review and recommendation on the sale of public land, and the vacation of streets and alleys
Review and recommendation of redevelopment plans
Review and recommendations on modifications to the City's zoning code and zoning map
Review and action on formal development applications including applications for conditional use permit, variance, site plan review, expansion/change of nonconforming use, and land subdivision.

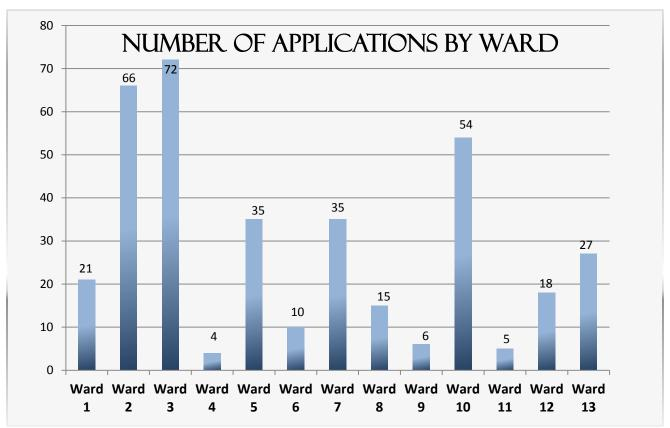
## 2012 LAND USE APPLICATIONS

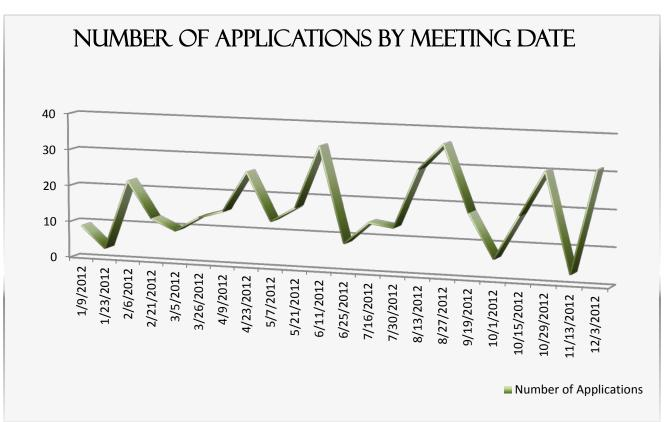


TOTAL NUMBER OF TEXT AMENDMENTS ACTED UP	PON:
TEXT AMENDMENTS	10

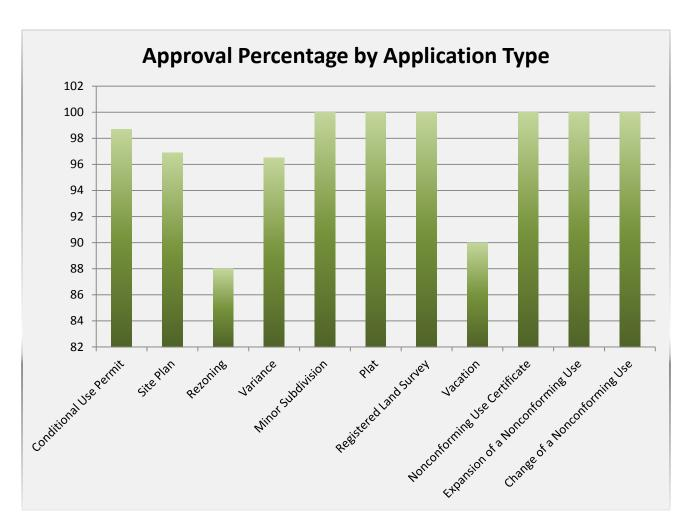
TOTAL NUMBER OF DWELLING UNITS APPROVED:	
DWELLING UNITS	4,335

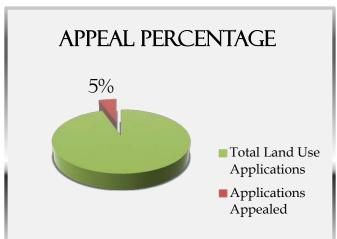
### 2012 LAND USE APPLICATIONS

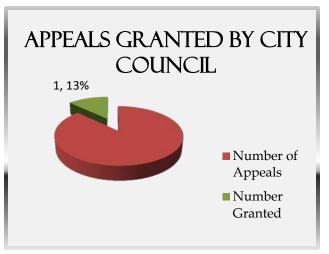




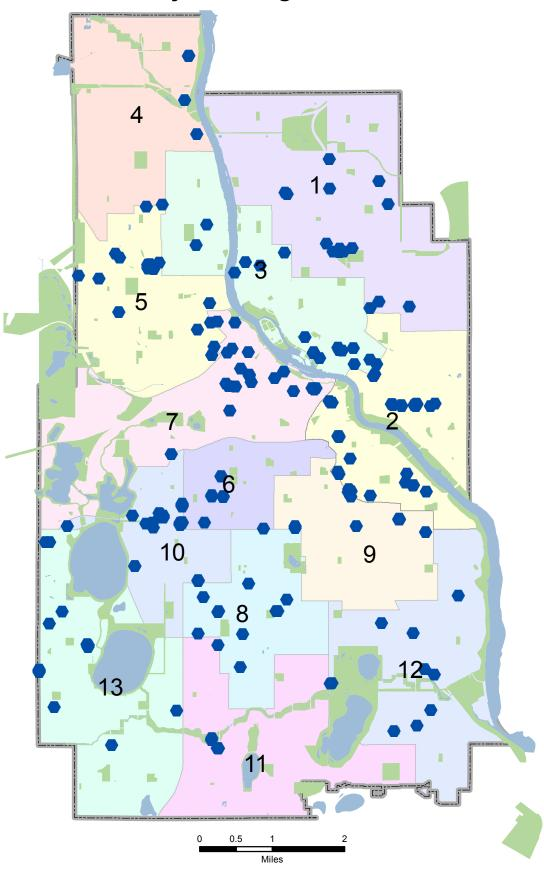
### 2012 LAND USE APPLICATIONS







# 2012 Land Use Applications - City Planning Commission









Data compiled from best available sources. The City of Minneapolis assumes no legal responsibility for the accuracy of this map. For illustrative purposes only.

## MAJOR PROJECTS: FIRST QUARTER

PROJECT NAME	ADDRESS	PROJECT DESCRIPTION
Waters on 50th	3500 W 50 <sup>th</sup> St	New residential building with 90 assisted living dwelling units
29th and Lyndale	2900-2910 Lyndale Ave S and 2901-2919 Aldrich Ave S	New mixed use building including 171 dwelling units and 9,045 square feet of commercial space
Mill and Main	501 Main St SE	New 180-unit residential building
Press Sure Print	600 26 <sup>th</sup> Ave NE, 2604 6 <sup>th</sup> St NE and 2607 6 <sup>th</sup> St NE	12,000 square foot addition to an existing warehouse building
City Walk Uptown	1312 Lake St W	New mixed use building with 92 dwelling units and 26,000 square feet of commercial space
Spirit on Lake	1238 Lake St E and 2930 13 <sup>th</sup> Ave S	New mixed use building with 46 dwelling units and 3,867 square feet of commercial space
North Loop Green PUD - Dock Street Apartments	333 Washington Ave N and 328 4 <sup>th</sup> St N	New mixed-use building including 185 dwelling units and 3,300 square feet of ground floor commercial space

## MAJOR PROJECTS: SECOND QUARTER

PROJECT NAME	ADDRESS	PROJECT DESCRIPTION
Orchestra Hall	1100 Marquette Ave	11,564 square foot addition to Orchestra Hall
Touchstone/PPL	2304-2312 Snelling Ave	New mixed use building with 40 assisted living units and 13,580 square feet of commercial space
Velo Flats	103 2nd St N	New mixed use building including 106 dwelling units and 11,598 square feet of commercial space
Nicollet Avenue Apartments	5422-5426 Nicollet Ave	New mixed use building with 45 dwelling units and 3,240 sq. ft. of commercial space
Keewaydin School	5209 30 <sup>th</sup> Ave S	45,000 square foot addition to existing school building, including a
Expansion		gymnasium, auditorium, cafeteria, offices, and eight new classrooms.
Minneapolis Leased Housing Associates	100 3 <sup>rd</sup> Ave SE, 300 2 <sup>nd</sup> St SE, 400 2 <sup>nd</sup> St SE	New Planned Unit Development with 255 dwelling units
Ambassador Press	1400 Washington Ave N	13,650 sq. ft. addition to an industrial building
1101 University	1101 University Ave SE	Multiple-family dwelling with 95 units
3533 Grand	3533-43 Grand Ave S	Multiple-family dwelling with 30 units
1810 Apartments	1810-14 Washington Ave S	New mixed use building with 214 dwelling units and 3,000 sq. ft. of commercial space
Washington and Walnut Flats	616-630 Washington Ave NE and 308 Walnut St	New mixed use building with 98 dwelling units and 11,172 sq. ft. of commercial space.
Lake Harriet Lower School Addition	4030 Chowen Ave S	32,000 square foot addition to existing school building
Dwell – Bigos Calhoun Greenway	3140 Chowen Ave S, 3129 Ewing Ave S	New Planned Unit Development with 185 new dwelling units
Soo Line City Apartments	101 5th St S	New mixed use building with 255 dwelling units and 11,100 sq. ft. of commercial space

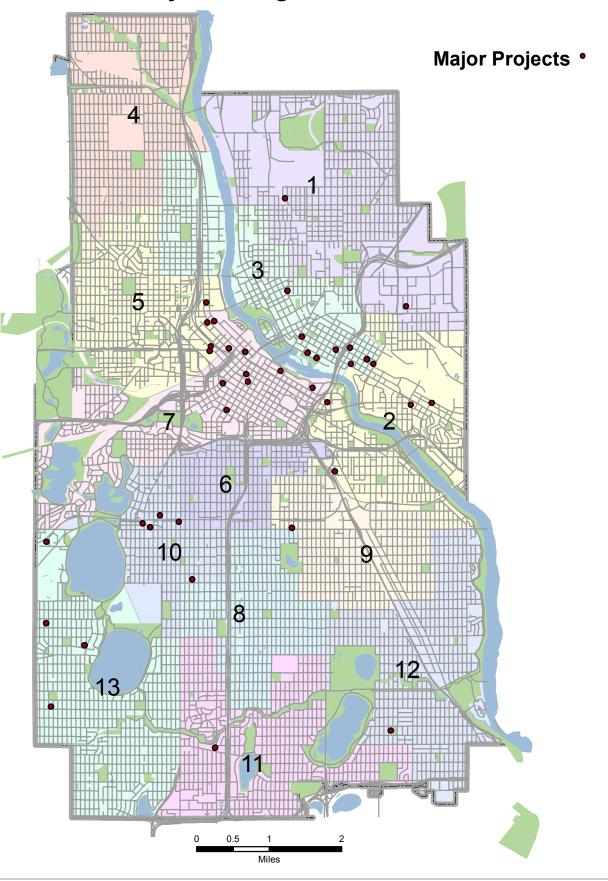
## MAJOR PROJECTS: THIRD QUARTER

PROJECT NAME	ADDRESS	PROJECT DESCRIPTION
600 5th Street LLC	600 5 <sup>th</sup> St N	Mixed use building with 78 dwelling units and 4,800
		square feet of ground floor retail
Walker Library	2880 Hennepin Ave S	A new 14,680 square foot library
Bennett Center and West	2820-28 Dupont Avenue South	New Planned Unit Development with 387 new
	and 281228 Emerson Avenue	dwelling units
	South and 1209 28th Street West	
		The state of the s
Andrew Riverside	401 8th Ave SE (412 8th Ave	Multi-family residential building with 56 units and an
Apartments	SE)	approximately 4,630 square foot ground level space to
		be used by the Andrew Riverside Presbyterian Church
WaHu/CPM Development	1016-1032 Washington Avenue	New mixed-use building with 333 residential dwelling
	SE, 1025 Delaware Street SE,	units and approximately 30,500 square feet of ground level commercial/retail space
Bepex Warehouse	and 2408 University Avenue SE 340 Taft St NE	A new 22,000 square foot warehouse
Xcel Energy	401 Nicollet Mall	A new 221,000 square foot office building
Brunsfield Place	915 Washington Ave N	Mixed-use development that includes a total of 50
		market-rate apartments, 9,000 square feet of ground
Douls Winter	110 and 124 12 <sup>th</sup> Ave S and	floor commercial/retail space
Park Vista	110 and 124 12 <sup>th</sup> Ave S and 1102 2 <sup>nd</sup> St S	Multi-family residential building with 169 units
The Interchange	417 5 <sup>th</sup> St N (528 7th St N)	Multi-modal transportation hub
The interenange	417 5 5011 (320 7015011)	Water-modal transportation in
		00
UTEC Mixed Use	1313 5 <sup>th</sup> St SE	Planned Unit Development consisting of 330 dwelling
		units and approximately 46,500 square feet of
		commercial space
815 2 <sup>nd</sup> Street Apartments	901 2 <sup>nd</sup> St N	Multi-family residential building with 137 units

## MAJOR PROJECTS: FOURTH QUARTER

PROJECT NAME	ADDRESS	PROJECT DESCRIPTION
4250 Upton	4250 and 4264 Upton Ave S	New mixed-use building including 18 dwelling units and 6,052 square feet of commercial space
Seward Senior Housing	2304 Snelling Ave S	New multi-family residential building with 60 dwelling units
501 15th Ave SE/1423 5th St SE	501 15th Ave SE and 1423 5th St SE	Multi-family residential building addition, with the new dwelling units
UTEC Mixed Use	1313 5 <sup>th</sup> St SE	New planned unit development with 317 dwelling units and approximately 45,000 sq. ft. of commercial space
525 10 <sup>th</sup> Ave SE	525 10 <sup>th</sup> Ave SE	New multi-family residential building with 10 units
The Station on 4 <sup>th</sup>	2635 4 <sup>th</sup> St SE	New planned unit development with 194 dwelling units
City Place Lofts	730 Hennepin Ave	Incorporate 55 dwelling units and ground-floor commercial uses in an existing building
Ceresota Building	512 2 <sup>nd</sup> St S	Incorporate 117 dwelling units into existing building
The 155	312 Central Ave SE	New mixed-use planned unit development with 81 dwelling units

### 2012 Major Projects-City Planning Commission









Data compiled from best available sources. The City of Minneapolis assumes no legal responsibility for the accuracy of this map. For illustrative purposes only.

### 2012 ZONING CODE TEXT AMENDMENTS

#### Film, Video and Audio Production

Ordinance No. 2012-Or-011 and -012 (adopted 3/8/2012). This amendment allows for film, video and audio production as a permitted use in the Commercial Districts and establishes specific development standards for these uses. (Chapters 536 and 548).

#### Urban Agriculture

Ordinance No. 2012-Or-016, 017, 018, 019, 020, 021, 022, 023, 024, 025, 026, 027 (adopted 03/30/2012). This amendment implements the policies of the Urban Agriculture Policy Plan. (Chapters 520, 530, 535, 536, 537, 541, 543, 546, 547, 548, 549, and 550).

#### Fees

Ordinance No. 2012-Or-014 and -015 (adopted 3/30/2012). This amendment adjusts the fees for specific land use and subdivision applications and establishes fees for new application types. (Chapter 525 and 598).

#### Length of Approvals

Ordinance No. 2012-Or-053 and 057 (adopted 8/3/2012). This amendment extends the length of time for which a decision from the Zoning Administrator or Planning Director or zoning approval granted by the City Planning Commission, Board of Adjustment, or City Council are valid. (Chapter 525).

#### Secondhand Goods Stores

Ordinance No. 2012-Or-054, -055 (adopted 8/3/2012). This amendment eliminates all spacing requirements related to secondhand goods uses. (Chapters 536 and 537).

#### **Automated Dispensing of Gasoline**

Ordinance No. 2012-Or-056 (adopted 8/3/2012). This amendment allows unattended, automated dispensing of gasoline or other engine fuel. (Chapter 536).

#### Window Requirements for Film, Video and Audio Production Uses

Ordinance No. 2012-Or-063 (adopted 9/21/2012). This amendment establishes an exception to the minimum window requirement for film, video, and audio production uses. (Chapter 536).

#### **Currency Exchange Regulations**

Ordinance No. 2012-Or-064, -065, -066, -067, -068 (adopted 9/21/2012). This amendment revises regulations for payday lending establishments, including currency exchanges and industrial loan and thrift operations. (Chapters 520, 536, 541, 548, and 549).

#### Supportive Housing

Ordinance No. 2012-Or-084, -085 (adopted 12/14/2012). This amendment revises the definition and development standards for supportive housing uses, including revisions to the spacing requirements. (Chapters 520 and 536).

#### STADIUM VILLAGE UNIVERSITY AVENUE STATION AREA PLAN

Adopted by the City Planning Commission July 30, 2012 Adopted by the City Council August 31, 2012



The Stadium Village University Avenue Station Area Plan is a policy document produced by the City of Minneapolis, in partnership with the University and County, to guide land use and development around the Stadium Village station and surrounding areas along the light rail line for the next 20 years. It builds upon the policy direction of The Minneapolis Plan for Sustainable Growth, the City's comprehensive plan. It is meant to articulate a vision for the neighborhood based on existing City policy and input from residents, businesses, students, and employees throughout the planning process. The City, public institutions, and community organizations will use the plan to guide their own decision-making processes with incremental changes to realize the full vision.

The land use and development patterns in the Stadium Village have changed in many ways over the years. The historic core of the University campus has expanded greatly. The industrial areas have contracted, as other uses redeveloped formerly industrial sites. Residential areas still contain historic lower density cores, but now include numerous high density multi-family areas, especially around the edges and near the University. Commercial areas, while continuing to do fairly well, have changed in mix and composition of retail and services in response to changing customer base.

The plan largely affirms the current land use policy framework for the area. The Activity Center area and Transit Station Areas continue to be guided for high density mixed use. There is additional detail as to the appropriate mix of uses and character of each subarea. The area around the Prospect Park station is guided for the most significant transformation, as envisioned through the neighborhood planning process, moving from industrial to transit oriented mixed use. The plan does not make specific recommendations for zoning changes – following the previously adopted University & 29<sup>th</sup> plan, it supports change while allowing for flexibility regarding the timing and character of that change.